

# Directions to Ozarks RV Resort on Table Rock Lake

## From:

Little Rock, AR 180 Miles

(If coming North on 65, turn off GPS)

Kansas City, MO 238 Miles

Dallas, TX 420 Miles

St. Louis, MO 280 Miles

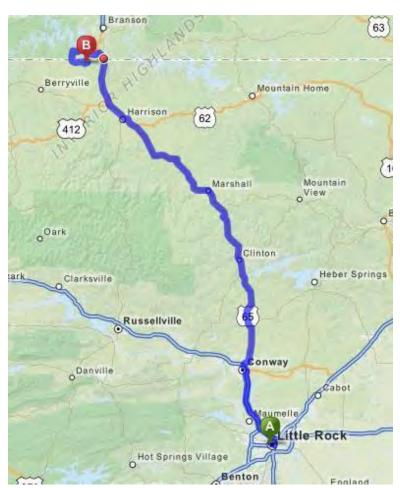
Springfield, MO 72 Miles

## Directions to Ozarks RV Resort from Little Rock

180 Miles – 3 Hours, 45 Minutes

#### **TURN OFF GPS**

The **preferred route** is Highway 65 to Highway 86; an optional route is listed on another page.



Take 65 north from Little Rock all the way to Hwy 86. Turn left on 86

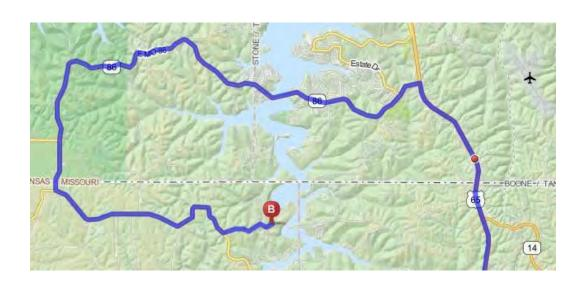
#### Do not follow your GPS to Denver.

Continue west bound and cross the bridge over Table Rock Lake and drive about 12 miles to Blue Eye

Do not take the curve to stay on Hwy 86, but drive straight onto Hwy 13 through Blue Eye and then turn left on 311 at the Y intersection.

Follow 311 about 5 miles to County Road 663 and the entrance to **Ozarks RV Resort on Table Rock Lake** on the left

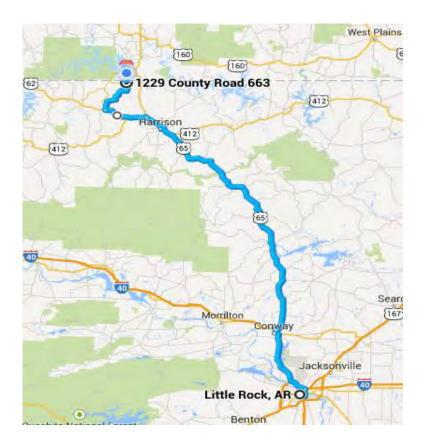
Continue 1 mile to the office



# Optional Route to Ozarks RV Resort from Little Rock

181 Miles – 3 Hours, 26 Minutes

#### DO NOT FOLLOW GPR NORTH OF HARRISON, AR

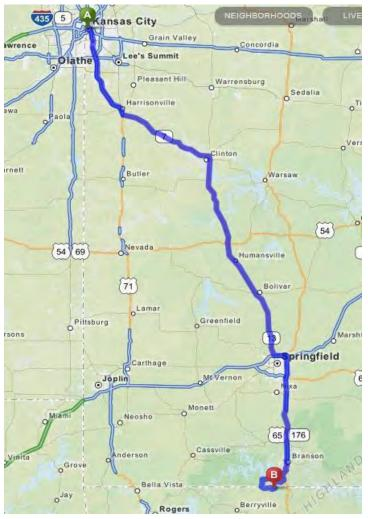


Take 65 north from Little Rock. North of Harrison, take HWY 62 west towards Eureka Springs. Do not follow you GPS to Denver.

In Green Forrest, turn right on AR 311. Follow AR 311 to sign on right for **Ozarks RV Resort on Table Rock Lake.** Turn right. Continue 1 mile to office.

# Directions to Ozarks RV Resort from Kansas City, MO

### 238 Miles – 4 Hours, 10 Minutes



Take Hwy 72 south from Kansas City to Harrisonville

Take Hwy 7 to Clinton

Take Hwy 13 from Clinton to Springfield. Turn left (east) on Interstate 44

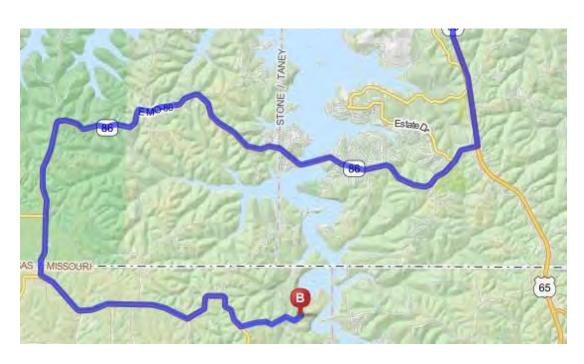
Take 44 east about 5 miles to Hwy 65. Turn south to Branson

Go through Branson on 65 to Hwy 86

Turn right on 86 and cross the bridge and drive about 12 miles to Blue Eye

Do not take the curve to stay on Hwy 86, but drive straight onto Hwy 13 through Blue Eye and then turn left on 311 at the Y intersection.

Follow 311 about 5 miles to County Road 663 and the entrance to **Ozarks RV Resort on Table Rock Lake,** on left



## Directions to Ozarks RV Resort from Dallas, TX

420 Miles – 7 Hours, 18 Minutes



Take 69 north out of Dallas to Interstate 40.

Take 40 east to 49 (formerly 540). Turn north to 412 in Springdale, exit 72.

Take 412 east to 45 north (20 miles)

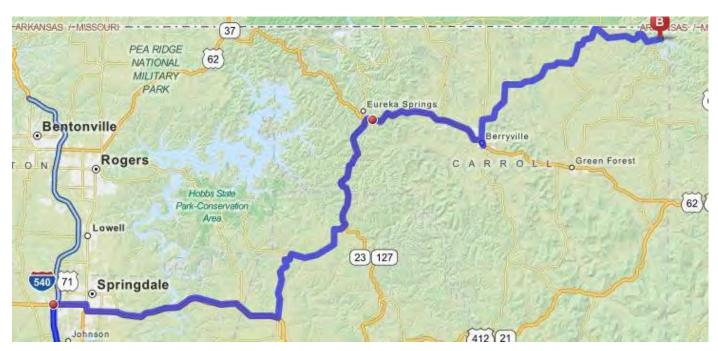
Take 45 north to 12 east.

Take 12 east to 23 north to Eureka Springs. At Eureka Springs, take 62 east to Berryville.

In Berryville, turn left at the stop light past Walmart, by the gas station. Turn left again at the stoplight on to Hwy 21. Take 21 north thru Oak Grove to Blue Eye

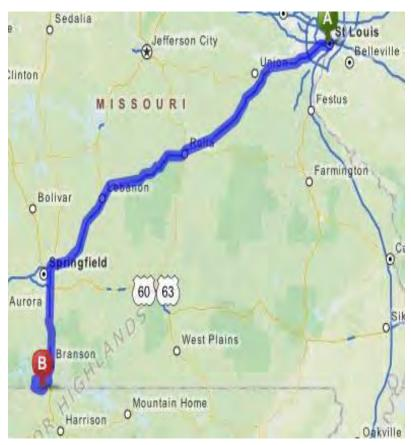
Turn right on Hwy 311 just before Blue Eye and follow 5 miles to County Road 663 (Our entrance is on the left)

Turn left on 663, 1 mile to office.



## Directions to Ozarks RV Resort from St. Louis, MO

480 Miles – 4 Hours, 36 Minutes



Take Interstate 44 south out of St. Louis to Springfield, MO. Turn south on Hwy 65 to Branson. Go through Branson on 65 to Hwy 86

Turn right on 86 and cross the bridge and drive about 12 miles to Blue Eye

Do not take the curve to stay on Hwy 86, but drive straight onto Hwy 13 through Blue Eye and then turn left on 311 at the Y intersection

Follow 311 about 5 miles to County Road 663 and the entrance to **Ozarks RV Resort.** Continue 1 mile to the office

